

# **Drought and Construction Techniques Influence Ecosystem-Level Restoration of a Brackish Marsh**

Anna R. Armitage, Chuan-Kai Ho, Eric N. Madrid, Michael T. Bell, Erin Kinney, Antonietta Quigg Department of Marine Biology, Texas A&M University at Galveston

Drought impacts on emergent plants were

small and similar among habitat types

Drought caused blooms of benthic

diatoms in all habitat types,

particularly the reference site

Sep11

Date

Excavate

Filled .

Pumped

Reference

Sep10

Date

25000

20000

(u3/cm<sup>3</sup>) 10000

5000

Aug09

Summer 2007

Summer 2008



#### Introduction

Compensatory habitat restoration can be a useful mitigation tool, but different restoration methods may vary in ecological success. Restoration construction designs vary in terms of soil placement and elevation gradients. These designs may alter features such as erosion and accretion rates and connectivity between habitat types, and may subsequently influence the development of plant and animal communities.

Habitat restoration success is often gauged by assessing a few prominent plant canopy characteristics. However, recovery of these structural canopy features may not correspond with the development of ecological functions such as food web support, nutrient cycling, or carbon storage. To evaluate the restoration of these functions, the standard practice of measuring percent plant cover may need to be augmented by concurrently documenting the development of soil and water characteristics in restored areas and comparing those characteristics to a reference site.

In concept, the ecological development of restored habitats will follow a trajectory towards reference conditions. However, variability in biotic and abiotic conditions over space and time may influence succession patterns in restored habitats. In particular, extreme environmental conditions, such as the exceptional drought in Texas in 2011, may cause restored habitats to diverge from reference conditions. Alternatively, drought may create uniformly stressful conditions and lead to convergence of reference and restored habitats

#### Questions

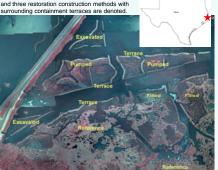
- Does plant canopy development correspond with the development of soil and water characteristics in a restored brackish marsh?
- Does habitat construction method influence ecological restoration trajectories?
- Is the influence of habitat construction method on marsh restoration altered by drought conditions?

#### Methods

The study site (Fig. 1) included a reference marsh and restored emergent marshes that were constructed in 2007-2008 using three soil sources and designs: 1) mounds created using soil excavated from adjacent subtidal habitat, 2) mounds excavated then surrounded by dredge material to decrease surrounding water depth (filled), and 3) mounds created from dredge material *pumped* in directly from a nearby canal. Each habitat type was surrounded by vegetated containment terraces constructed with soil from an upland dredge disposal site.

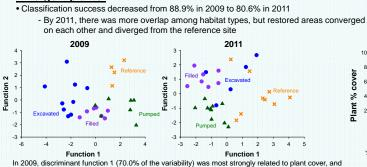
Plant, soil, and water characteristics were measured quarterly beginning in January 2009; destructive sampling of soil and belowground biomass was performed once/year. To compare overall ecosystem structure among sites, discriminant function analyses were performed for the August 2009, September 2010, and September 2011 datasets.





## Emergent plants:

Results

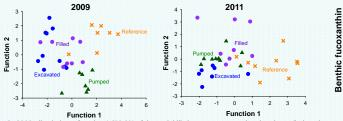


function 2 (28.2%) was related to belowground biomass. In 2011, discriminant function 1 (64.0%) was most strongly related to belowground biomass, and function 2 (31.5%) was related to plant cover.

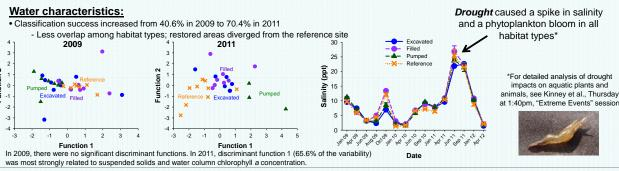
### Soil characteristics:

 Classification success decreased from 87.5% in 2009 to 76.5% in 2011 - By 2011, there was more overlap among habitat types, but restored areas

converged on each other and diverged from the reference site




In 2009, discriminant function 1 (59.0% of the variability) was most strongly related to soil phosphorus content, and function 2 (34.7%) was related to soil nitrogen, sand, and organic contents. In 2011, discriminant function 1 (64.1%) was the only significant function, and it was most strongly related to benthic fucoxanthin and chlorophyll a concentrations.



**Conclusions & Implications** 

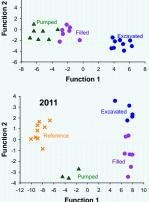
-unction

- At the emergent plant level, each construction approach successfully vielded at least some plant characteristics that were similar to the reference site. demonstrating that brackish marsh restoration is achievable on the short-term.
- As the suite of measured variables increased in complexity, the dissimilarity between the reference and restored sites increased.
  - Marsh recovery does not appear to be on a trajectory towards reference conditions.
  - At the ecosystem level, each of the restoration types was unique relative to the others, and none of them resembled the reference site.
  - Drought impacts were minor for emergent vegetation, but caused high salinity and blooms of benthic and planktonic microalgae, possibly altering trophic pathways in the marsh.



Ecosystem-level analysis:

· Includes plant, soil and water



In 2009, discriminant function 1 (51,1% of the variability) was most strongly related to emergent plant metrics, especially plant cover. Function 2 (38.4%) was related to soil characteristics, particularly soil phosphorus content, In 2011, discriminant function 1 (89,1%) was most strongly related to the concentration of suspended solids, and function 2 (5.6%) was related to emergent plant cover, plant belowground biomass, and water column chlorophyll a concentration



Acknowledgements





Many thanks to TGLO Research & Development and Coastal Management Programs for funding, TPWD for site access and logistical support, Chevron for advice and guidance, and the crews of the Coastal Wetlands and Phytoplankton Labs at TAMLIG for field assistance