Assessing Resilience, Adaptability, and Transformability in Indonesian Mangrove Social-ecological Systems



Ben Brown
Presentation at MMM4 – St Augustine, Fla. 2016



Rapid Feasibility Assessments Potential of Large-Scale Ecological Mangrove Rehabilitation to Drive Social, Economic and Ecological Recovery in Three Regionally Important Indonesian Mangrove Systems







INDONESIA FOREST AND CLIMATE SUPPORT

Rapid Feasibility Assessments Potential of Public-Private Partnerships to Drive Social, Economic and Ecological Recovery in Four Regionally Important Indonesian Mangrove Systems AUGUST 6, 2015



Feasibility Assessments





Kajian Ketahanan Sosial-Ekonomi-Ekologi (*Resilience Assessment*) di Mimika dan Asmat dan Pengembangan Rencana Aksi Lorentz Lowlands Landscape (*Mimika* – Asmat)

















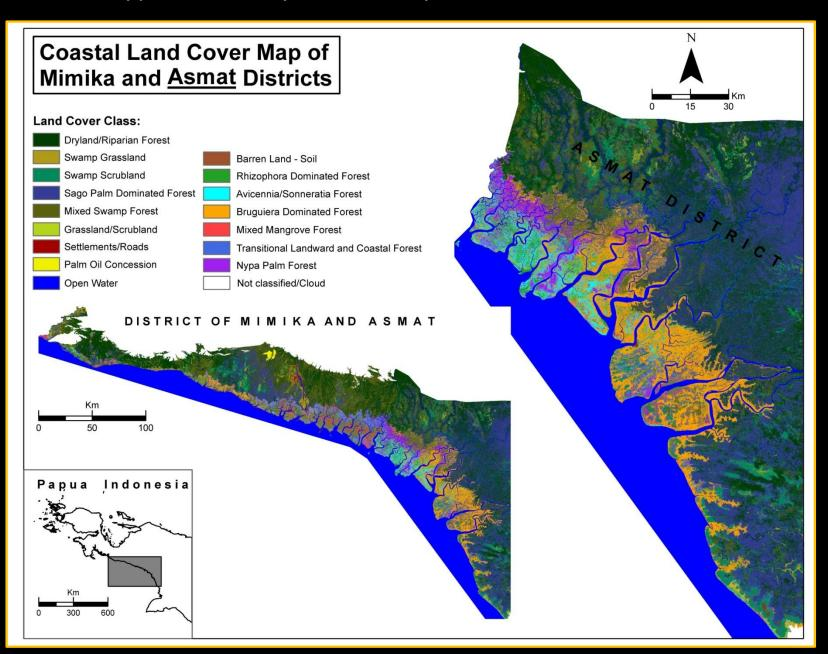





Typology of Mangrove Rehabilitation Systems



Type 1: Nearly Pristine System - Lorentz Lowlands



Type 1: Lorentz Lowlands – Adaptive Cycle



Type 1: Lorentz Lowlands



Development Threats

Erosion of Traditional Management

Research/Collaboration Opportunity



Available online

Economic valuation Mangrove

Coastal management

Ecosystem service

Climate Compatible Development

Keywords:

science. Here we explore how the new policy concept of Climate Compatible Development (CCD) can be applied to achieve better outcomes. We use economic valuation approaches to combine socio-economic data, projections of forest cover based on quantitative risk mapping and storyline scenario building exercises to articulate the economic consequences of plausible alternative future scenarios for the mangrove forests of the South Kenya coast, as a case study of relevance to many other areas. Using data from 645 household surveys, 10 focus groups and 74 interviews conducted across four mangrove sites, and combining these with information on fish catches taken at three landing sites, a mangrove carbon trading project and published data allowed us to make a thorough (although still partial) economic valuation of the forests. This gave a current value of the South Coast mangroves of USD 6.5 million, or USD 1166 ha-1, with 59% of this value on average derived from regulating services. Quantitative risk mapping, projecting recent trends over the next twenty years, suggests a 43% loss of forest cover over that time with 100% loss at the most vulnerable sites. Much of the forest lost between 1992 and 2012 has not been replaced by high value alternative land uses hence restoration of these areas is feasible and may not involve large opportunity costs. We invited thirty eight stakeholders to develop plausible storyline scenarios reflecting Business as Usual (BAU) and CCD - which emphasises sustainable forest conservation and management - in twenty years time, drawing on local and regional expert knowledge of relevant policy, social trends and cultures. Combining these scenarios with the quantitative projections and economic baseline allowed the modelling of likely value added and costs avoided under the CCD scenario. This suggests a net present value of more than US\$20 million of adoption of CCD rather than BAU. This work adds to the economic evidence for mangrove conservation and helps to underline the importance of new real and emerging markets, such as for REDD + projects, in making this case for carbon-rich coastal habitats. It demonstrates a policy tool - CCD - that can be used to engage stakeholders and help to co-ordinate policy across different sectors towards mangrove conservation © 2015 Elsevier Ltd. All rights reserved



Ecosystem Valuation >>> Conceptual Models – Drivers Analysis – Shocks Analysis >>> Scenario Development >>> Trade-off Analysis >>>

Formal government commitment to Climate Compatible Development

Research Need: Appropriate Livelihoods Development

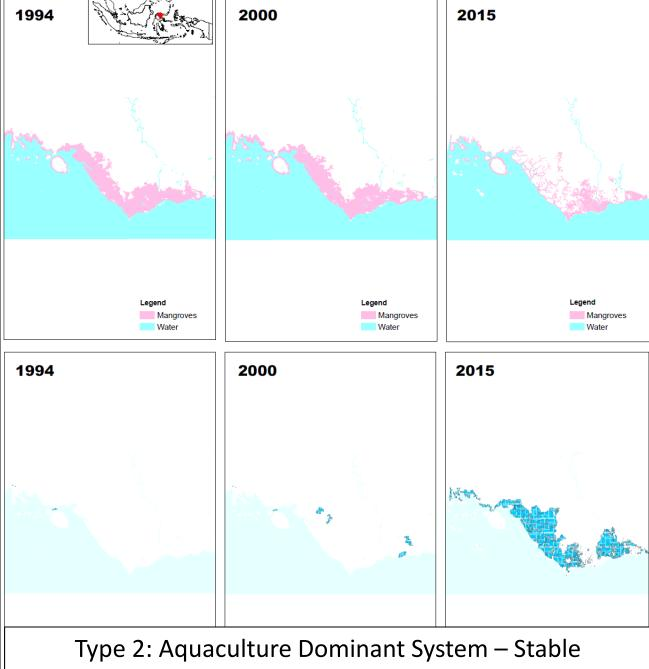


On-going Action-Research: Rekindling Adat

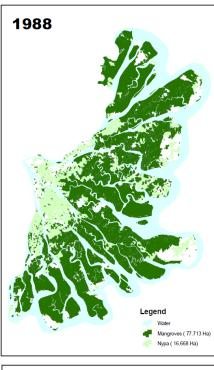


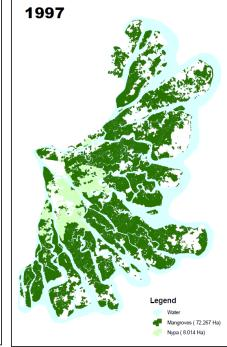






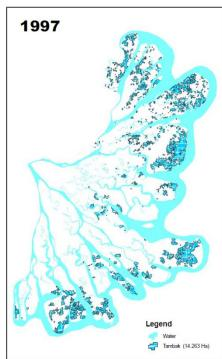
(ex. TP-Gorontalo & MD-East Kalimantan)













Biophysical Rehabilitation Capital

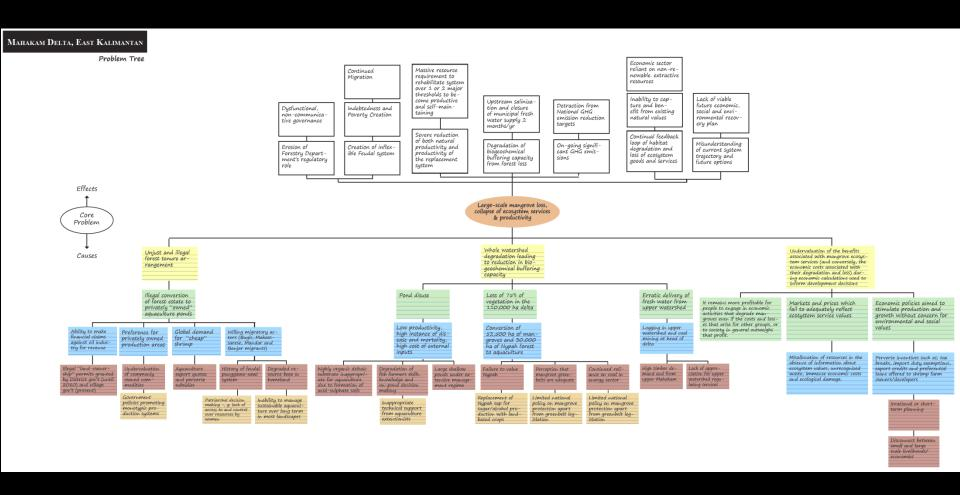


Biophysical Rehabilitation Capital





Biophysical Rehabilitation Capital



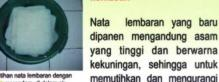
Rehabilitation and investment in sustainable industrial development including *Punggawa* (Bosma et al. 2012, Brown et al., 2015, Davie et al., 2012, Visser et al., 2016)

Research Need: Sustainable Economic Development

diletakkan dalam ruangan selama 4 jam sehingga larutan nira di dalamnya menjadi dingin. Setelah larutan dalam baki sudah dingin, kertas penutup baki dibuka dan larutan nira dalam baki fermentasi ditambahkan 200 ml starter (inokulasi dengan A. xylinum) yang sudah diinkubasi (berumur) 7 hari. Permukaan baki fermentasi ditutup kembali dengan kertas koran dan diletakkan dalam ruang dengan suhu 28 -30° C sehingga proses fermentasi berlangsung. Setelah proses fermentasi berlangsung selama 9-11 hari, nata lembaran terbentuk dan hasil produksi nata lembaran dapat dipanen.



3. Produksi nata fruticans kemasan



keasamannya, maka nata lembaran tersebut direndam di dalam air selama tiga hari dengan cara mengganti air

rendaman setiap hari. Setelah itu nata lembaran kemudian dipotong menjadi ukuran lebih kecil (sekitar 1x1x1 cm) sehingga berbentuk dadu.

Pemotongan nata lembarar Potongan-potongan nata

vang berukuran kecil tersebut ditiriskan selama 3 jam dan dicuci dengan air bersih, kemudian direbus sampai mendidih dan selanjutnya ditiriskan lagi selama 3 jam. Irisan nata yang sudah direbus dan ditiriskan selaniutnya dicuci dan dibuat adonan. Pembuatan adonan nata dilakukan dengan mencampurkan bahan-bahan dengan komposisi sesuai

Tabel 1. Komposisi bahan untuk adonan nata fruticans

Bahan	Satuan (Unit)	Volume atau berat
Nata	kg	10
Air	It	10
Gula pasir	kg	4
Garam	gr	50
Asam sitrat	gr	25
Natrium benzoat (Sodium benzoat)		12
Essence (Vanilla)	gr	125

Adonan nata direbus sampai mendidih dan selanjutnya dikemas. Pada pengemasan yang menggunakan wadah yang terbuat dari bahan kaca, misalnya stoples, maka adonan nata dapat dikemas dalam keadaan panas. Untuk pengemasan yang menggunakan wadah yang terbuat dari bahan plastik (cup plastik), adonan nata didinginkan lebih dahulu sebelum dimasukkan kedalam cup. Cup vang sudah berisi adonan kemudian ditutup dengan seal menggunakan alat pres Sealer machine. Nata yang sudah dikemas menggunakan cup selanjutnya dipanaskan (pasteurisasi) dengan cara merebus di dalam dandang/panci. Perebusan dilakukan dengan menggunakan panas yang agak rendah (kurang dari 100 °C) agar seal penutup kemasan tidak terbuka. Setelah dipanaskan sekitar 15 menit, kemasan nata dalam cup plastik dikeluarkan dari panci perebus dan dianginkan hingga bagian luar kemasan kering.








Produk Nata dalam kemasan cup plastik

Informasi lebih lanjut dapat menghubungi:

Balai Penelitian Kehutanan Makassar Jl. Perintis Kemerdekaan Km. 16,5, Sudiang - Makassar. Telepon: 0411-554049, Fax: 0411-554058

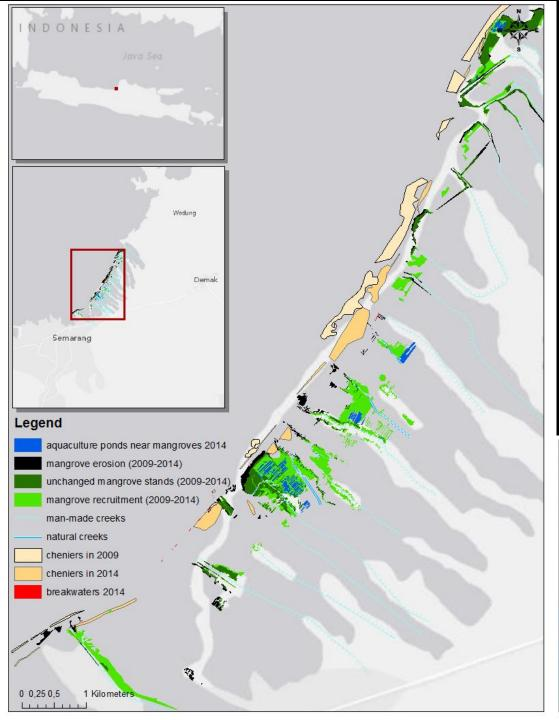
Teknologi Pengolahan Nira Nipah untuk Produk Nata Fruticans





KEMENTERIAN KEHUTANAN BADAN PENELITIAN DAN PENGEMBANGAN KEHUTANAN BALAI PENELITIAN KEHUTANAN MAKASSAR

menjadi ukuran kecil (1x1x1 cm)




Type 3: Aquaculture Dominant System – Eroding/Subsiding (ex: Demak – Central Java)











Research Need: Review of Erosion Control Methods

8.7.8 Erosion Control - Low Shell Breakwater
Site: Pelican Island, Sebastian, Florida, USA

Overview: Pelican Island shrank by 50% over the past century and a half (2 ha to 1 ha), due to a mangrove die-off of the natural oyster bed protecting the island, and subsequent erosion, leading to lowered elevations. Capture of sediment was required, in order to re-establish mangroves.


A pair of activities took place in phases to rehabilitate mangroves. The first step included planting of smooth cordgrass and Rhizophora mangle at appropriate elevations, and the anchoring of oyster bags around stressing mangroves as an attempt to increase substrate elevation.

A second stage involved "cresting" a natural wave break off the NW (windward) side of the island. This was achieved by airlifting 250 cubic meters of oyster shell (weighing 450,000 lbs) with a helicopter and enhancing the natural "sand-bar, oyster reef." The resultant low-relief shell breakwater was permeable in nature, but reduced wave energy allowing for sediment deposition over time on the leeward side of the wall. (Figure 8.30).

Expansion to 1.3 ha of salt marsh and mangrove forest took place within 2 years after the intervention and totaled 1.5 ha within 4 years.



Fig: 8.30: Loss of mangrove and salt marsh coverage over time on Pelican Island (a). A low rock break-wall was constructed (airlifted by helicopter) in 2001 (b-d), resulting in the deposition of sediment on the lee side of the breakwall (e), and subsequent increase of mangrove and salt-marsh coverage (f-g).



















Hillsborough Bay, Tampa, Fla Cargill Fertilizer Inc.


Type 4: Silvaculture landscapes







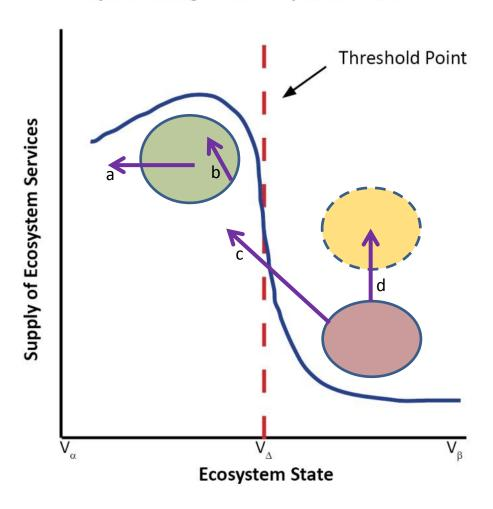
Harvest Canals – Change in Tidal Prism



"Cryptic ecological degradation" (Dahdouh-Guebas et al., 2005a)



System Regimes v. Optimal States



V = LAI, Surface Elevation, % of floral diversity, etc.

- a) Resilience building
- b) Enhancement
- c) Rehabilitation
- d) Intentional transformation

Thank You





seagrassroots@gmail.com